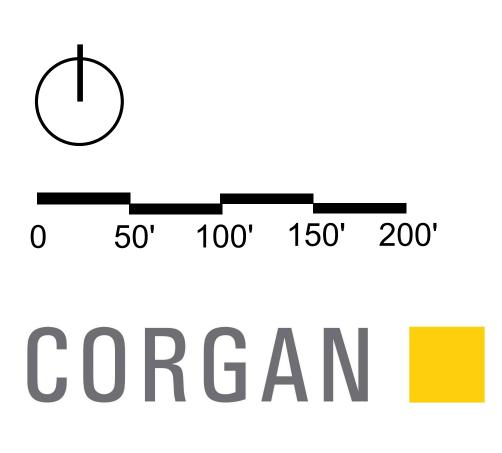
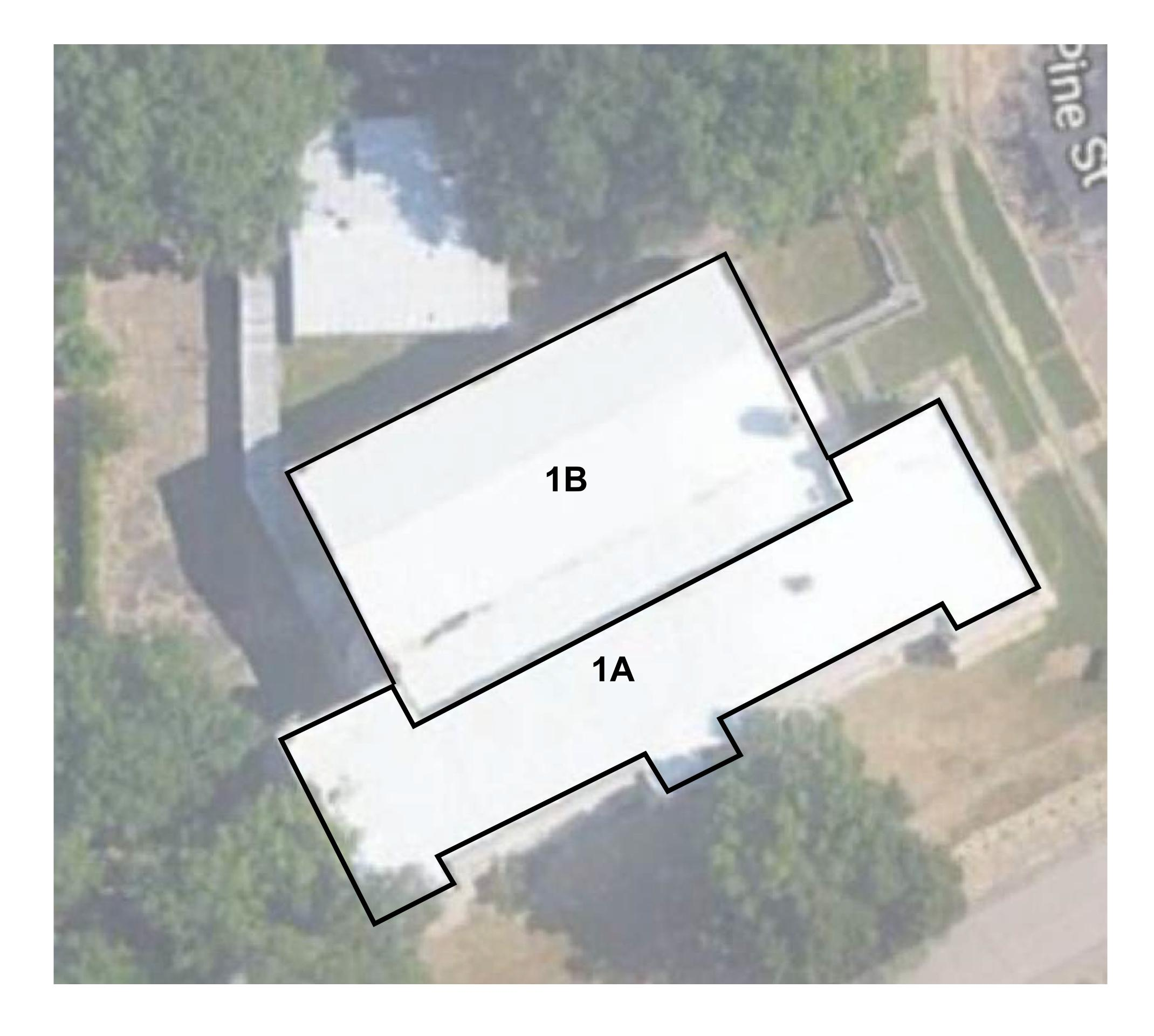
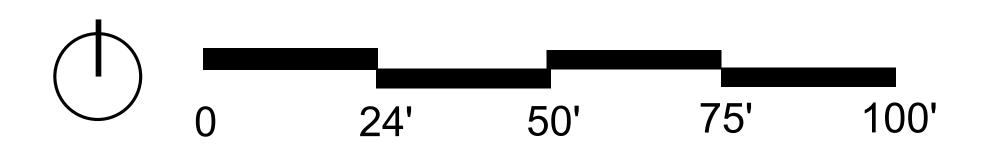


PINE STREET PROPERTY TEXARKANA ISD

OVERALL SITE PLAN










SOUTH ELEVATION



EAST ELEVATION


BUILDING 1

APPROX. SF

1A LEVEL 1: 7,500SF 1A LEVEL 2: 7,200SF

- 1B LEVEL 1: 8,800SF
- TOTAL SF: 23,500SF





0



EAST ELEVATION



WEST ELEVATION

BUILDING 2

APPROX. SF

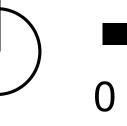
TOTAL SF: 22,000SF



LEVEL 1: 11,000SF LEVEL 2: 11,000SF









NORTH ELEVATION

BUILDING 3 APPROX. SF

TOTAL SF: 10,000SF



